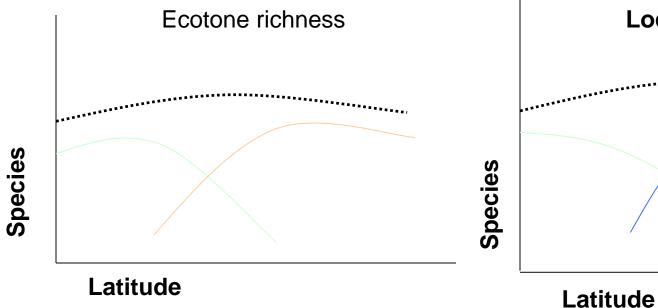


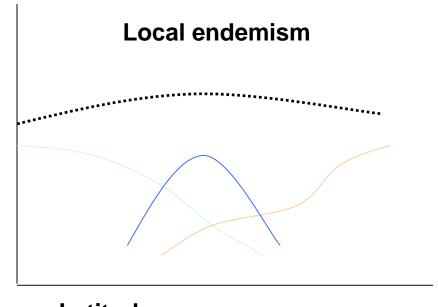
### **Species composition**

Species richness

Mediterranean species

Desert species

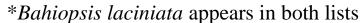




### Rare and endemic plant working group: Inventory of Rare, Threatened, Endangered and Endemic Plants of CFP Baja

O'Brien et al., Aliso, in press

LIST	# of Taxa
Baja CFP endemics	172
Near endemics (extending north)	44*
Near endemics (extending south)	23*
Endemic to the peninsula	48
TOTAL	286*



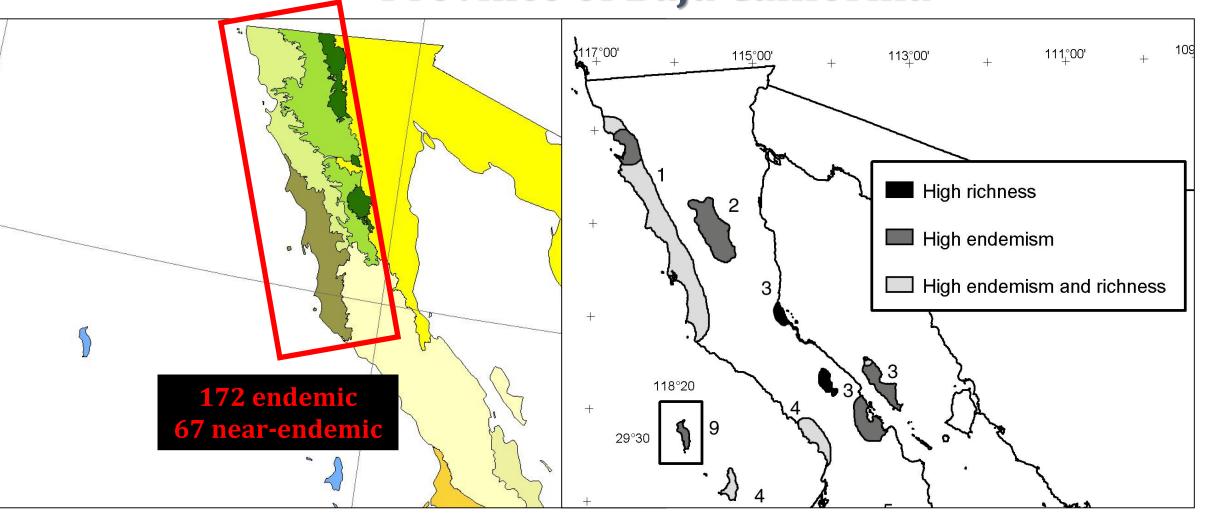






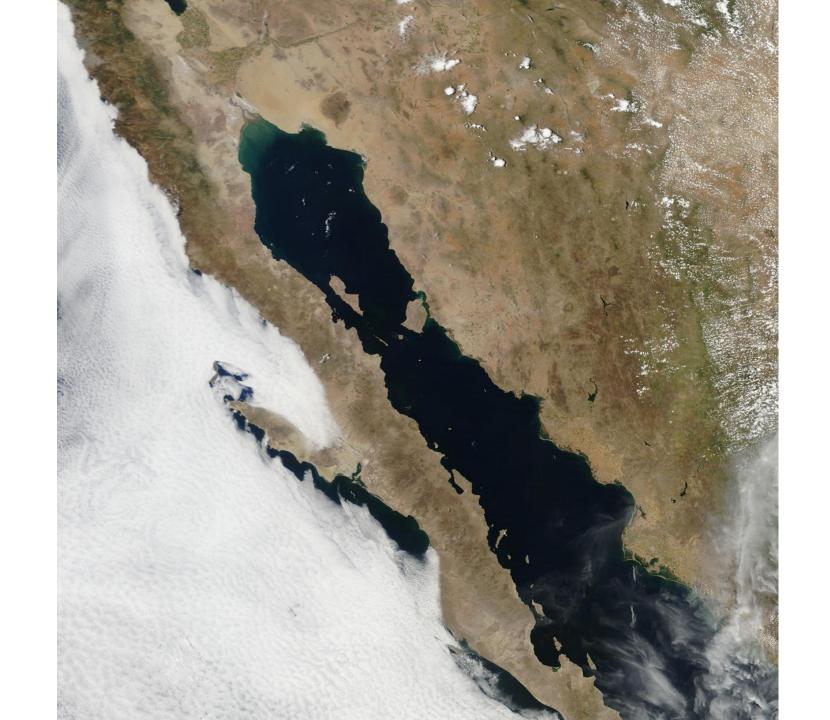
1,635 native taxa in the project


Endemic plants and the California Floristic Province of Baja California




Garcillán *et al.* (2010) Journal of the Southwest

Riemann & Ezcurra (2007) Biological Conservation







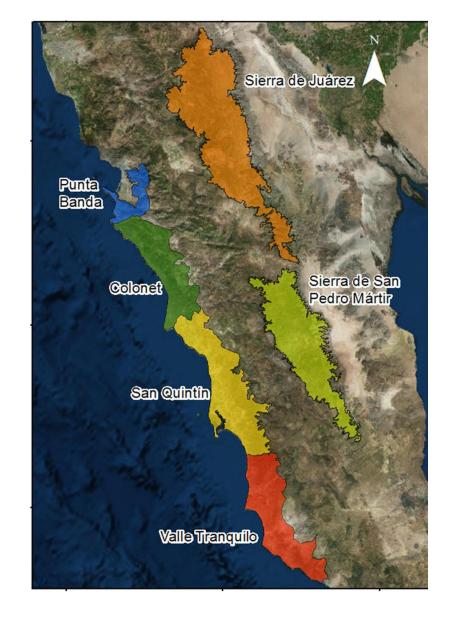
### 116°58'0"W 115°57'0"W 114°56'0"W Sierra de Juárez -32°0'0"N 32°0'0"N-**Punta** Banda Sierra de San Colonet Pedro Mártir 30°59'0"N--30°59'0"N San Quintin 29°58'0"N--29°58'0"N Valle Tranquille 115°57'0"W 116°58'0"W 114°56'0"W

## Where is endemism concentrated?

	Punta Banda	Colonet	San Quintín	Valle Tranquilo	San Pedro Mártir	Sierra Juárez
Elevation max (m)	1100	795	705	660	3080	1980
Elevation min (m)	0	0	0	0	1160	1170
Area (hectares)	44,560	134,310	194,650	163,380	224,400	352,500

### Plants by region

	Punta Banda	Colonet	Valle Tranquilo	Sierra San Pedro Mártir	San Quintín	Sierra Juárez
Total plant taxa	415	719	426	907	690	796
Native plants	349	616	382	849	569	738
% native	84	86	90	94	82	93
State endemics & near-endemics	39	56	57	64	70	37
Micro-endemics (& near-						
endemics)	4(+2)	4(+2)	0	24	2 (+4)	6
NOM plants	6	10	3	15	8	8



1794 plants in this analysis (1594 native)

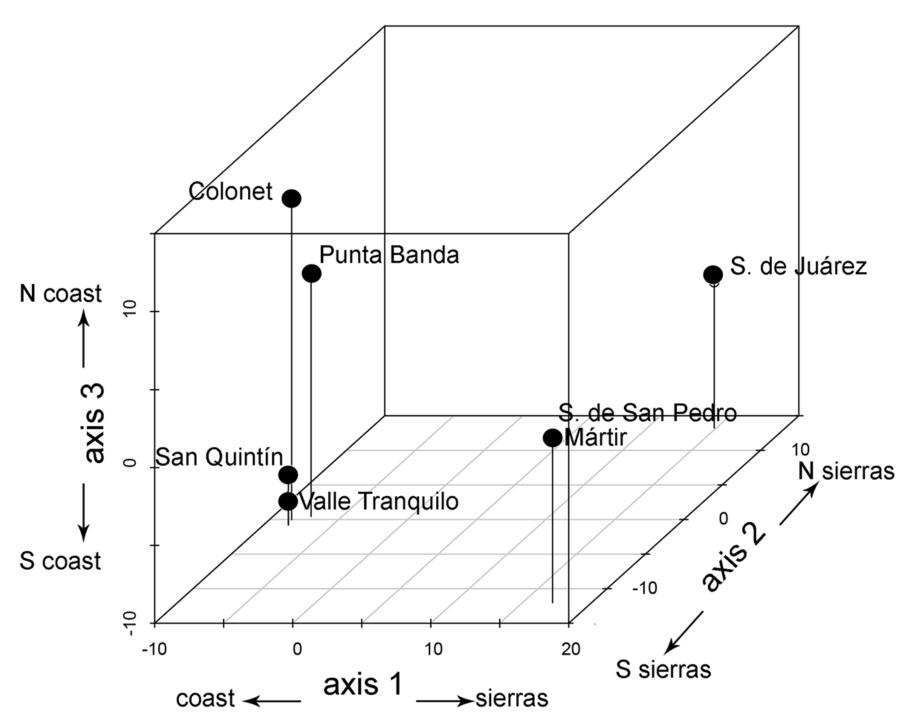
### Coast v. Mountains

	Coastal sites combined	Mountainous sites combined	
Total plant taxa	1074	1188	
Native plants	909	1109	
% native	85%	93%	
State endemics (& near-endemics)	148	103	
Micro-endemics (& near-endemics)	10 (+8)	30	
NOM plants	13	16	

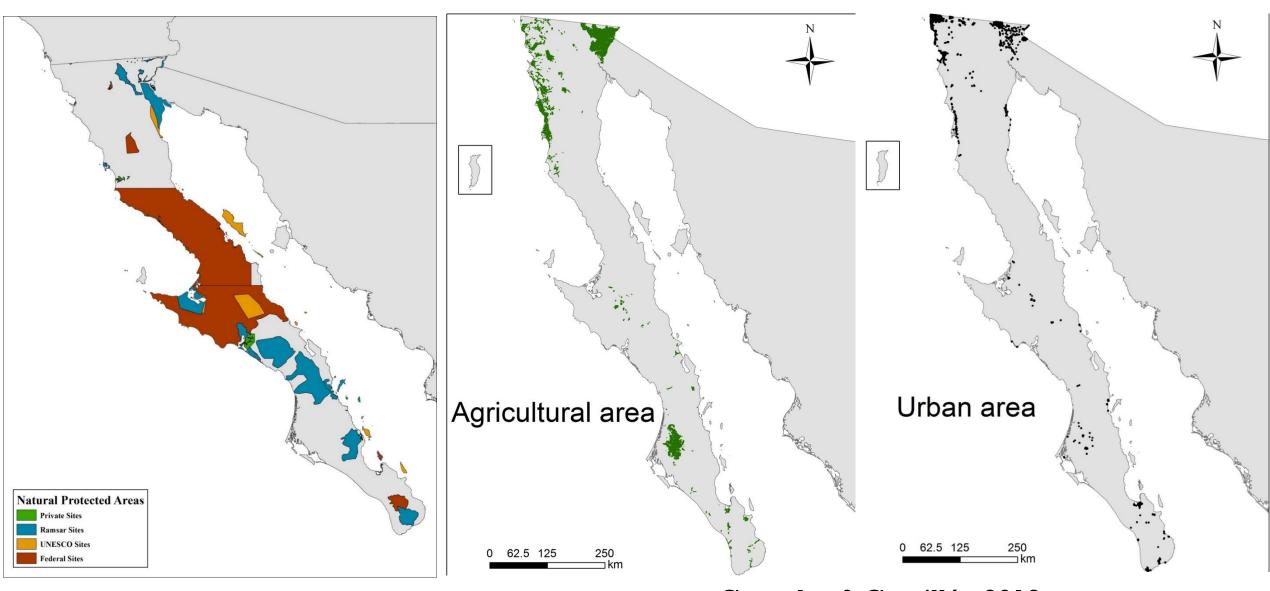


## Floristic relationships






### **Human footprint and Natural Protected Areas**



Gonzalez & Garcillán 2012

Biodiversidad y panorama de la conservación en la península de Baja California

Biodiversity and Conservation Landscape of the Peninsula of Baja California

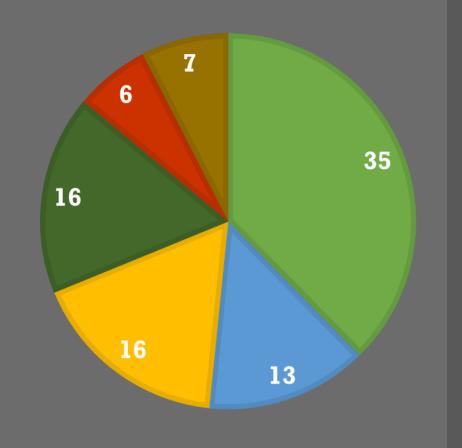


# Pulling the conservation landscape together....

https://www.sdnhm.org/science/conservation-priorities/

#### **Participants**

- NGO
- SDNHM
- Universities
- Government
- Private
- Philanthropic





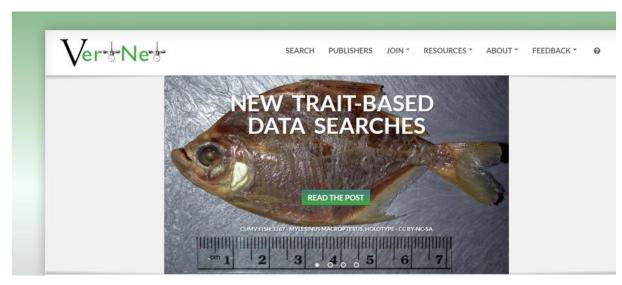


### **Data Sources**









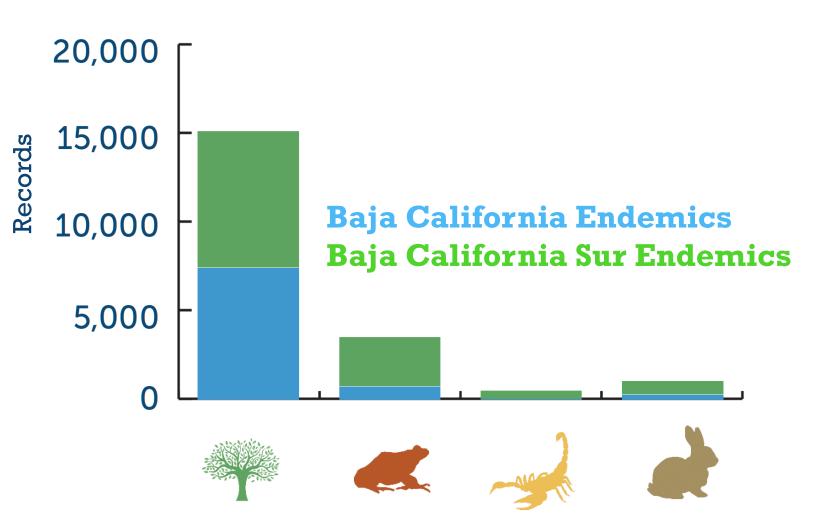


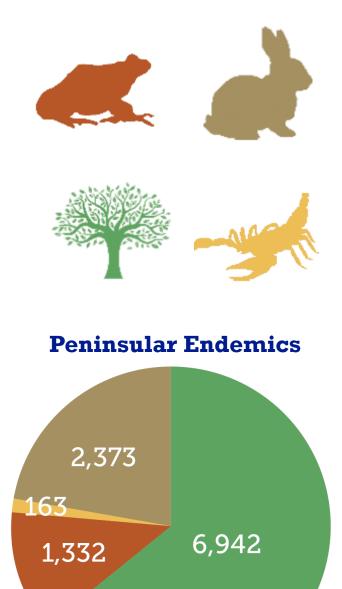
... and additional unpublished research datasets

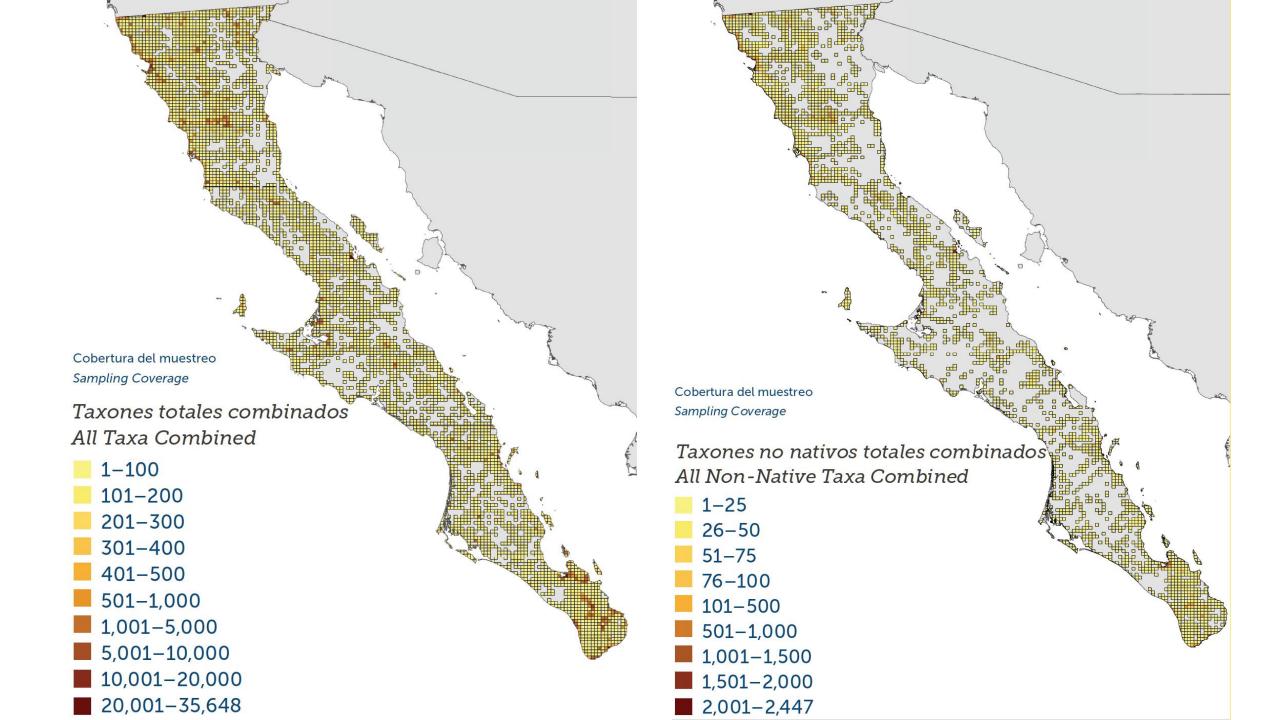
## Data included

Taxón / <i>Taxa</i>		Total	Colectas / Collections	Observaciones / Observations	
	Plantas / <i>Botany</i>	122,094	117,577	4,517	
	Anfibios y reptiles / Herps	24,963	14,962	10,001	
	Aves / Birds	462,611	18,673	443,938	
- March	Escorpiones / Scorpions	958	958	14	
*	Peces / Fish	2,141	2,141		
	Mamíferos / Mammals	23,193	16,342	2,754	
	Totales / Totals	635,960	168,441	461,224	

### Records by category







## Data and maps publicly available



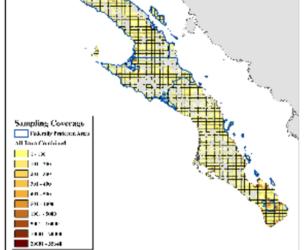
Get Started Explore Create

DATA BASIN | GROUPS | PENINSULAR CALIFORNIA CONSERVATION PRIORITIES

#### Peninsular California Conservation Priorities

Created by Melissa Stepek

Home Content Members Profile



### Welcome to Peninsular California Conservation Priorities.

To work with datasets, maps, galleries, and files in this group, click on the content button in the navigation bar above.

Message All Me



Mammals (9 folder(s) and 59 item(s))

Reptiles & Amphibians (9 folder(s) and 33 item(s))

